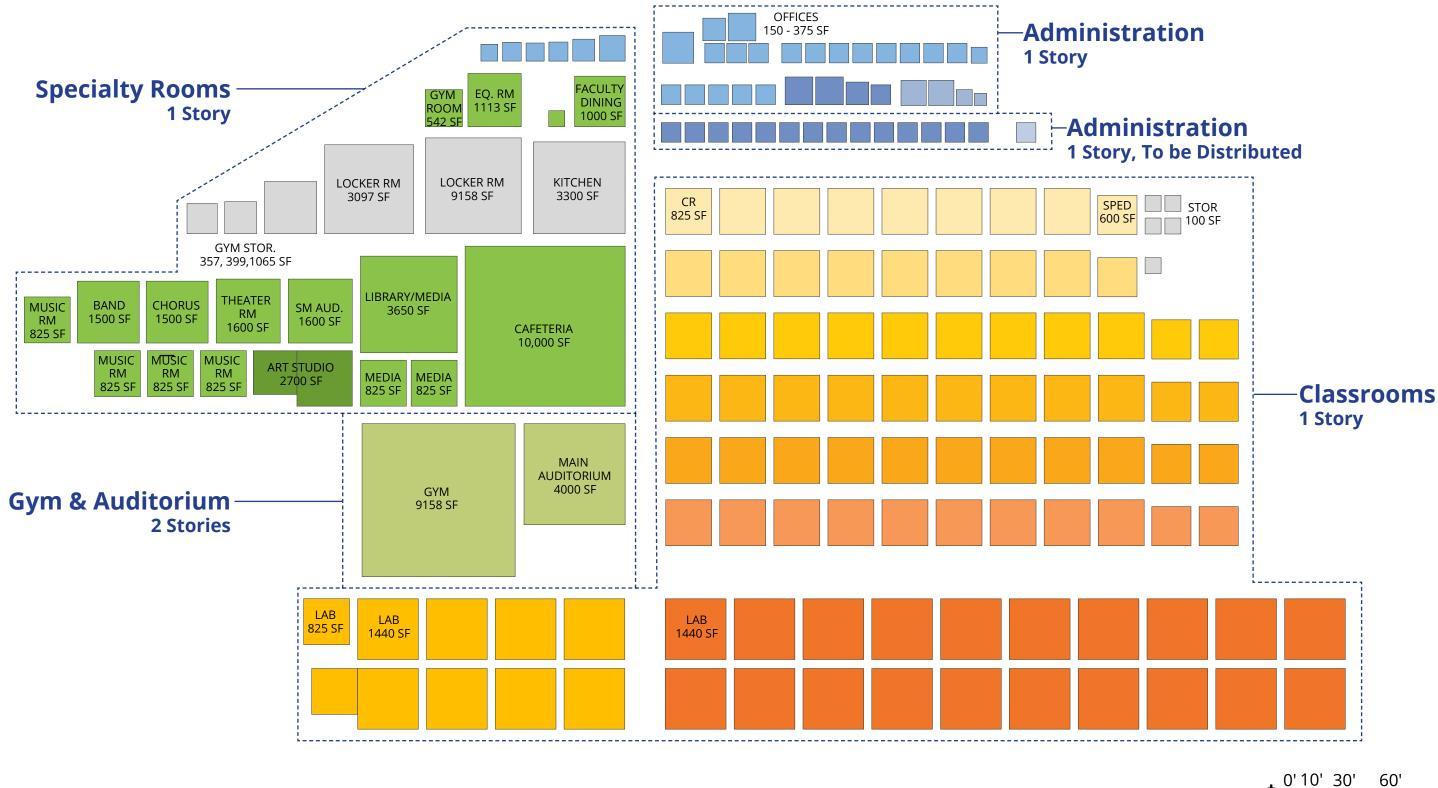
O'Bryant Massing Study

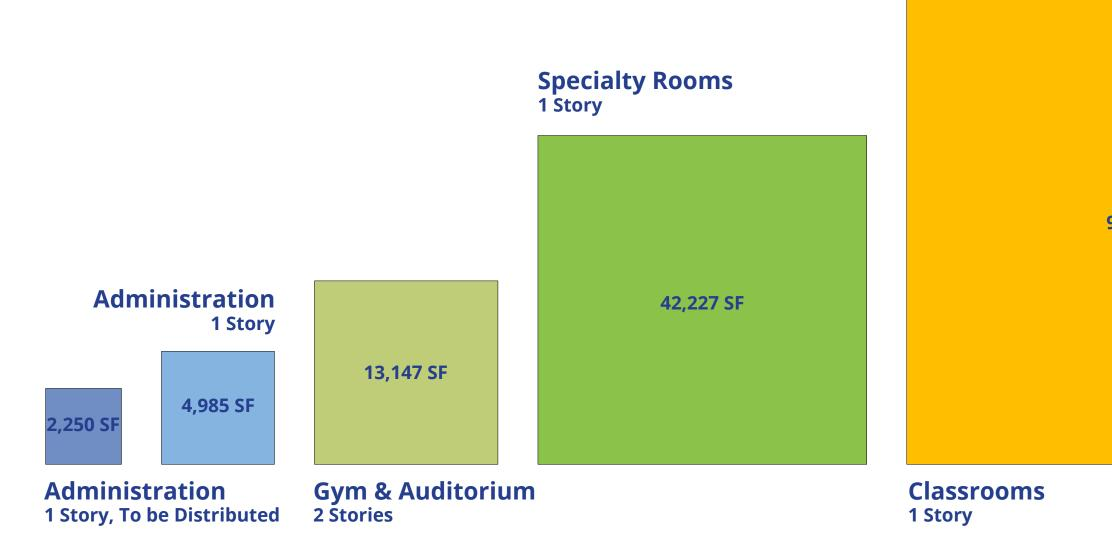
Massing Summary at Timility, BWSC, and Campbell Sites August 28, 2023





Program for 2,000 Students

Total Net SF	153,979 SF)
	155,575 51	_

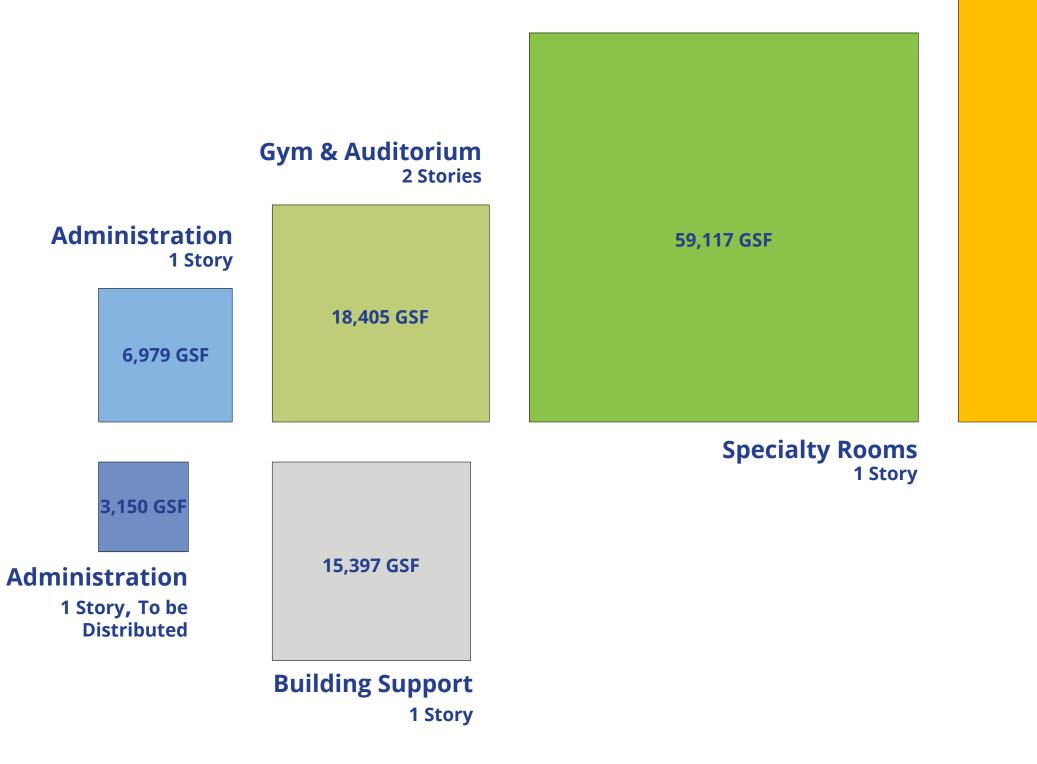


Required Program Areas

Combined program areas



Total Net SF	153,979 SF
Gross Factor	1.5
Total Gross SF	230,969 SF



Required Program Areas

Scaled program areas with added Gross Factor of 1.5

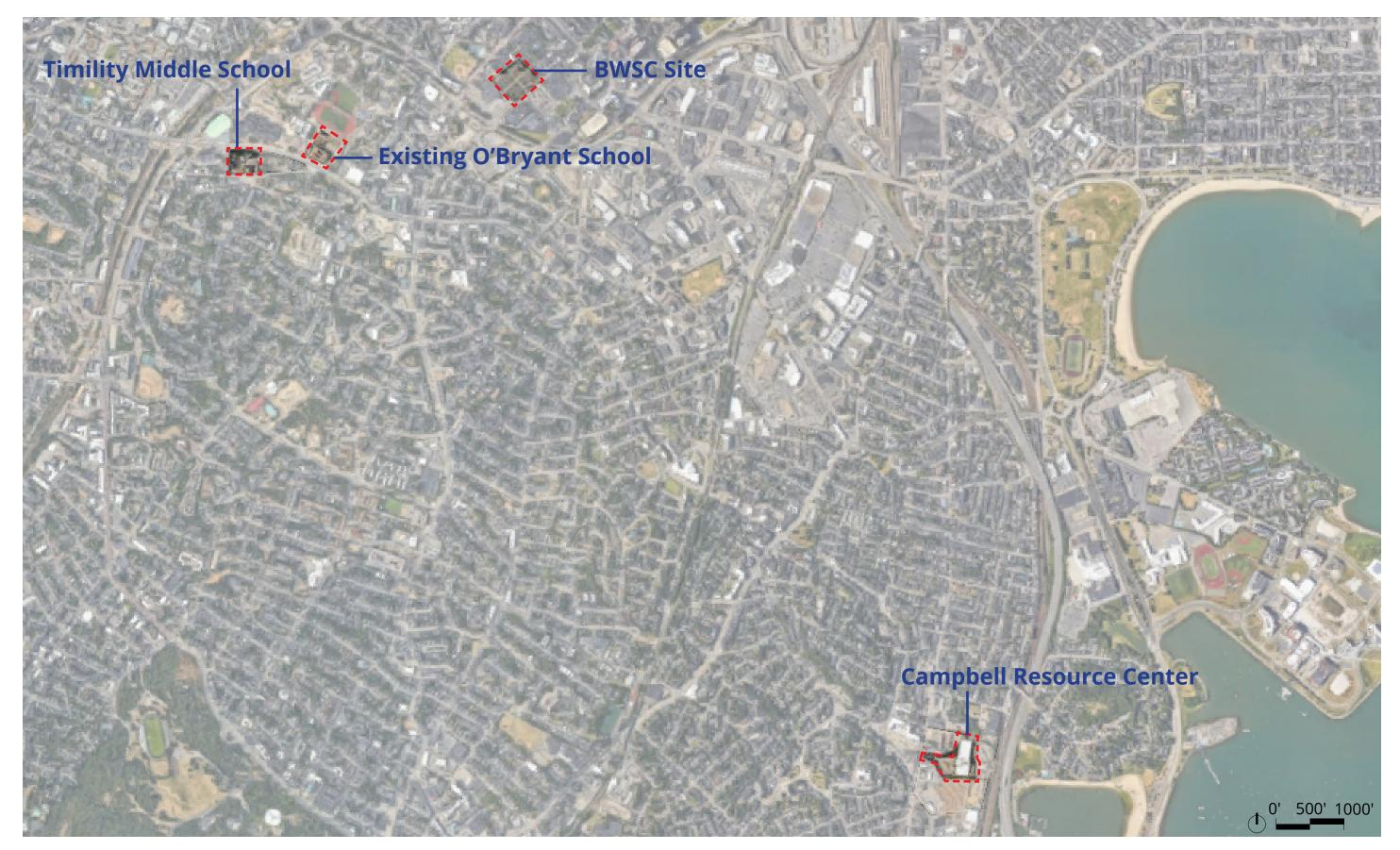
O'Bryant Massing Study

Classrooms 1 Story

127,918 GSF

Test Fit Studies

Map Source: cityofboston.gov



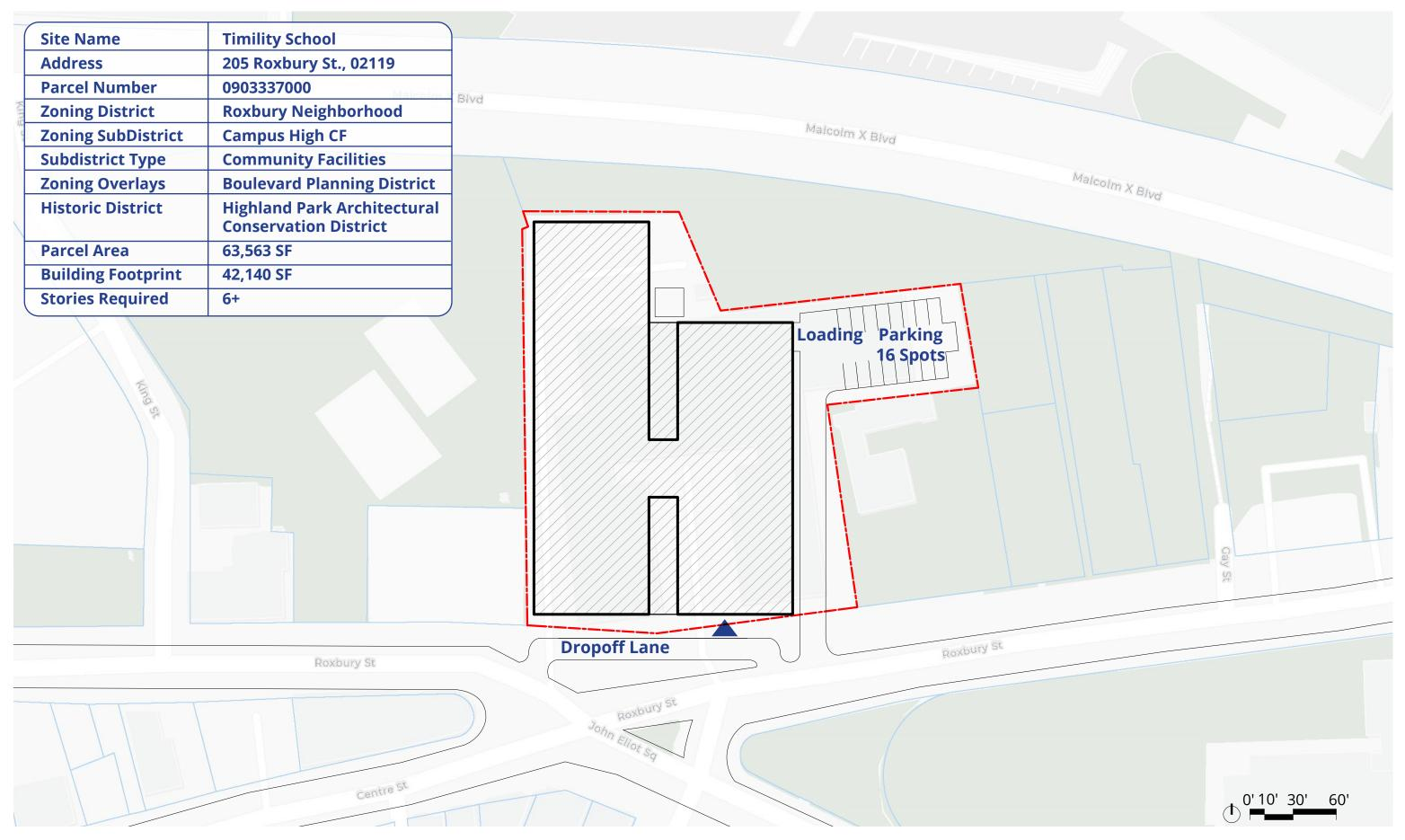
Site Locations for Study

Site locations across the Boston and Roxbury area



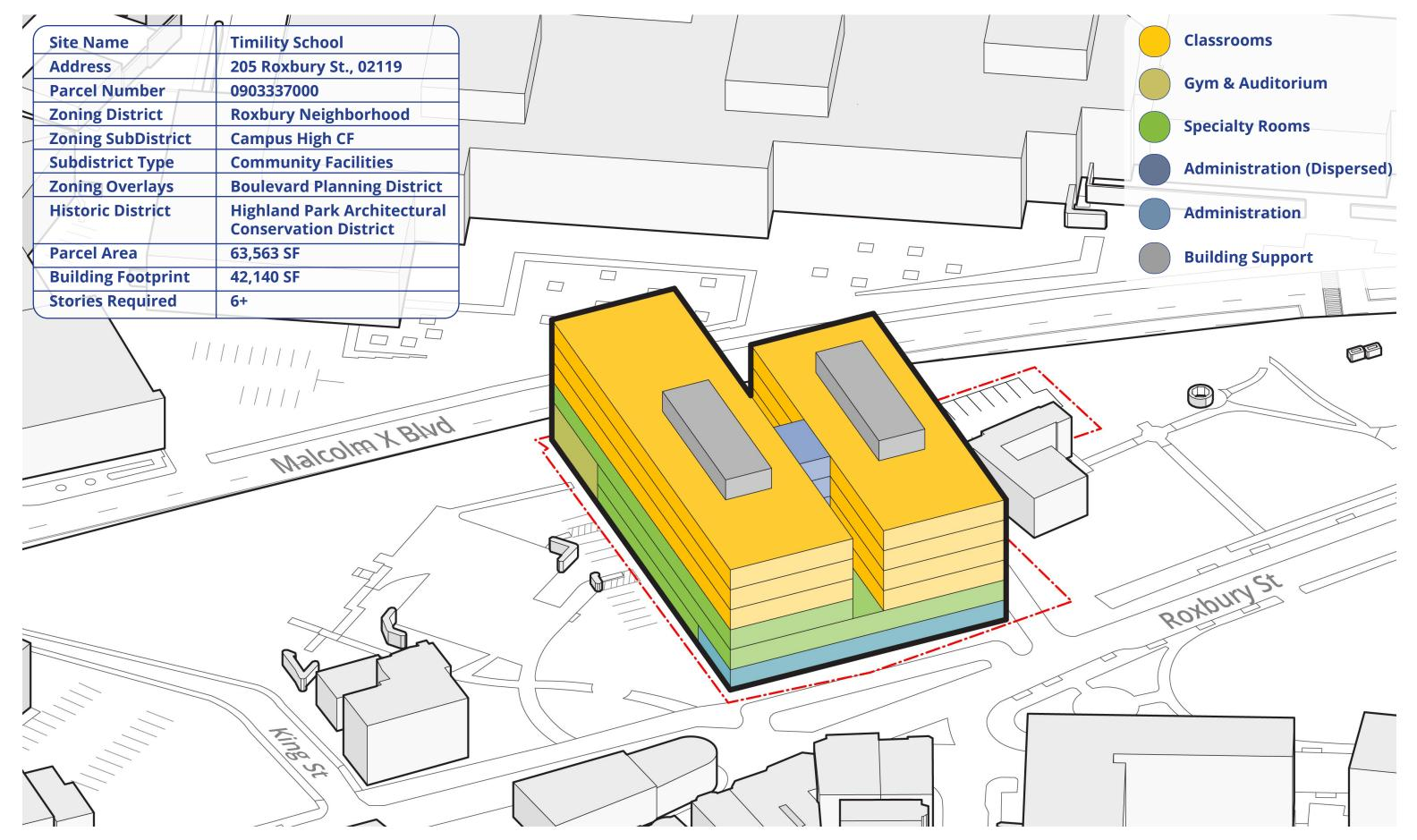
Timility School Site Location

Map view of the Timility School



Timility Site Plan

Roof plan of proposed building



Timility Massing Axon

Massing with program blocks



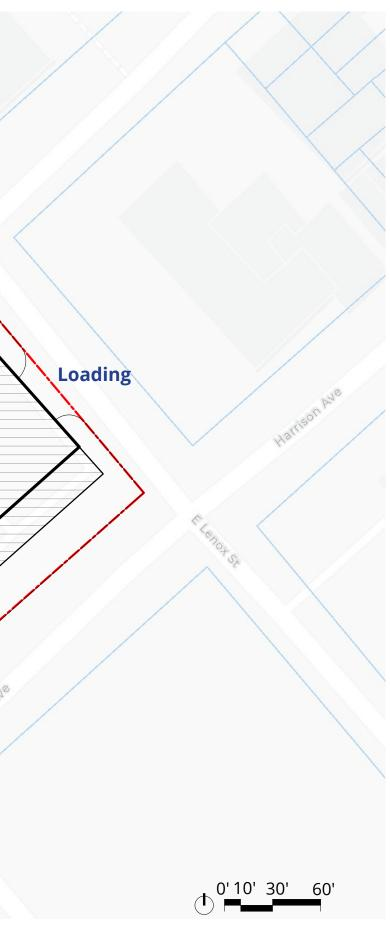
BWSC Site Location

Map view of the BWSC site

		Parkir 47 Spó		
ashingtonse				Layby L
	Thomas and the sp	Field	Newcomp	
		40,578 SF		
		40,578 SF		
Site Name	Boston Water & Sewer Commission			
Address	923 925 Harrison Av., 02118			
Address Parcel Number	923 925 Harrison Av., 02118 0801878010 (& others)	Read St.		
Address Parcel Number Zoning District	923 925 Harrison Av., 02118 0801878010 (& others) Roxbury Neighborhood	Read St.		
Address Parcel Number Zoning District Zoning SubDistrict	923 925 Harrison Av., 02118 0801878010 (& others) Roxbury Neighborhood New Market IDA	Read St.		
Address Parcel Number Zoning District Zoning SubDistrict Subdistrict Type	923 925 Harrison Av., 02118 0801878010 (& others) Roxbury Neighborhood New Market IDA Industrial Development Area			
Address Parcel Number Zoning District Zoning SubDistrict	923 925 Harrison Av., 02118 0801878010 (& others) Roxbury Neighborhood New Market IDA	Read St.		
Address Parcel Number Zoning District Zoning SubDistrict Subdistrict Type	923 925 Harrison Av., 02118 0801878010 (& others) Roxbury Neighborhood New Market IDA Industrial Development Area Groundwater Conservation District, Restricted Parking District, Coastal	Read St.		
Address Parcel Number Zoning District Zoning SubDistrict Subdistrict Type Zoning Overlays	923 925 Harrison Av., 02118 0801878010 (& others) Roxbury Neighborhood New Market IDA Industrial Development Area Groundwater Conservation District, Restricted Parking District, Coastal Flood Reslience Overlay District	Read St.		

BWSC Site Plan

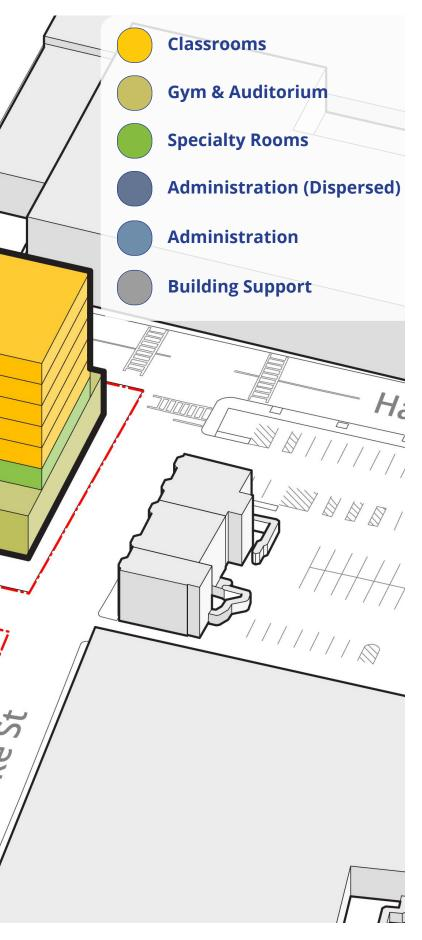
Roof plan of proposed building

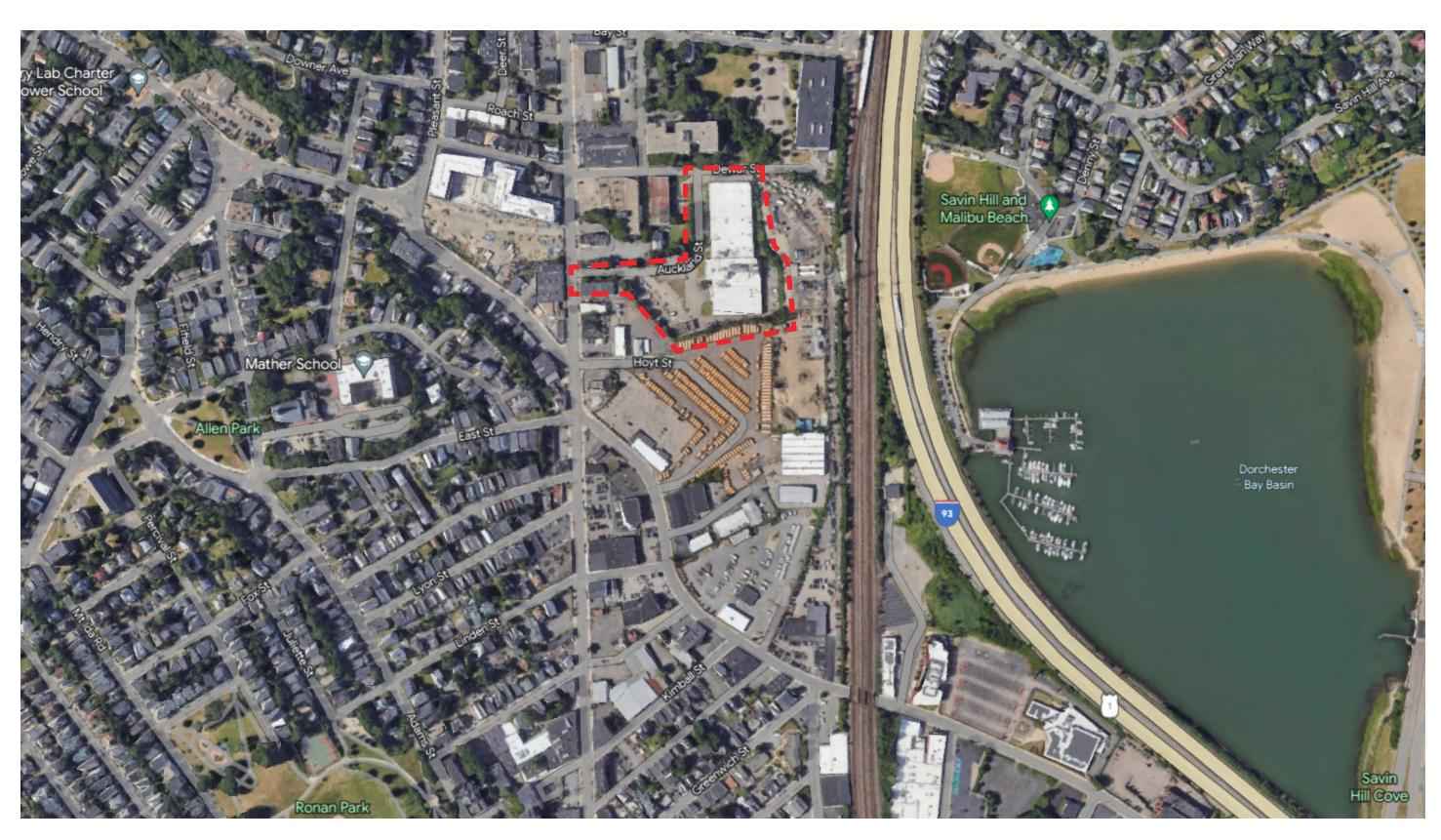


	Reed St
Site Name	Boston Water & Sewer Commission 923 925 Harrison Av., 02118
Address	923 925 Harrison Av., 02118
Parcel Number	0801878010 (& others)
Zoning District	Roxbury Neighborhood
Zoning SubDistrict	New Market IDA ち
Subdistrict Type	Industrial Development Area
Zoning Overlays	Industrial Development Area Groundwater Conservation District, Restricted Parking District, Coastal Flood Reslience Overlay District 128,710 SF 40,225 SF
Parcel Area	128,710 SF
Building Footprint	40,225 SF
Stories Required	

BWSC Massing Axon

Massing with program blocks

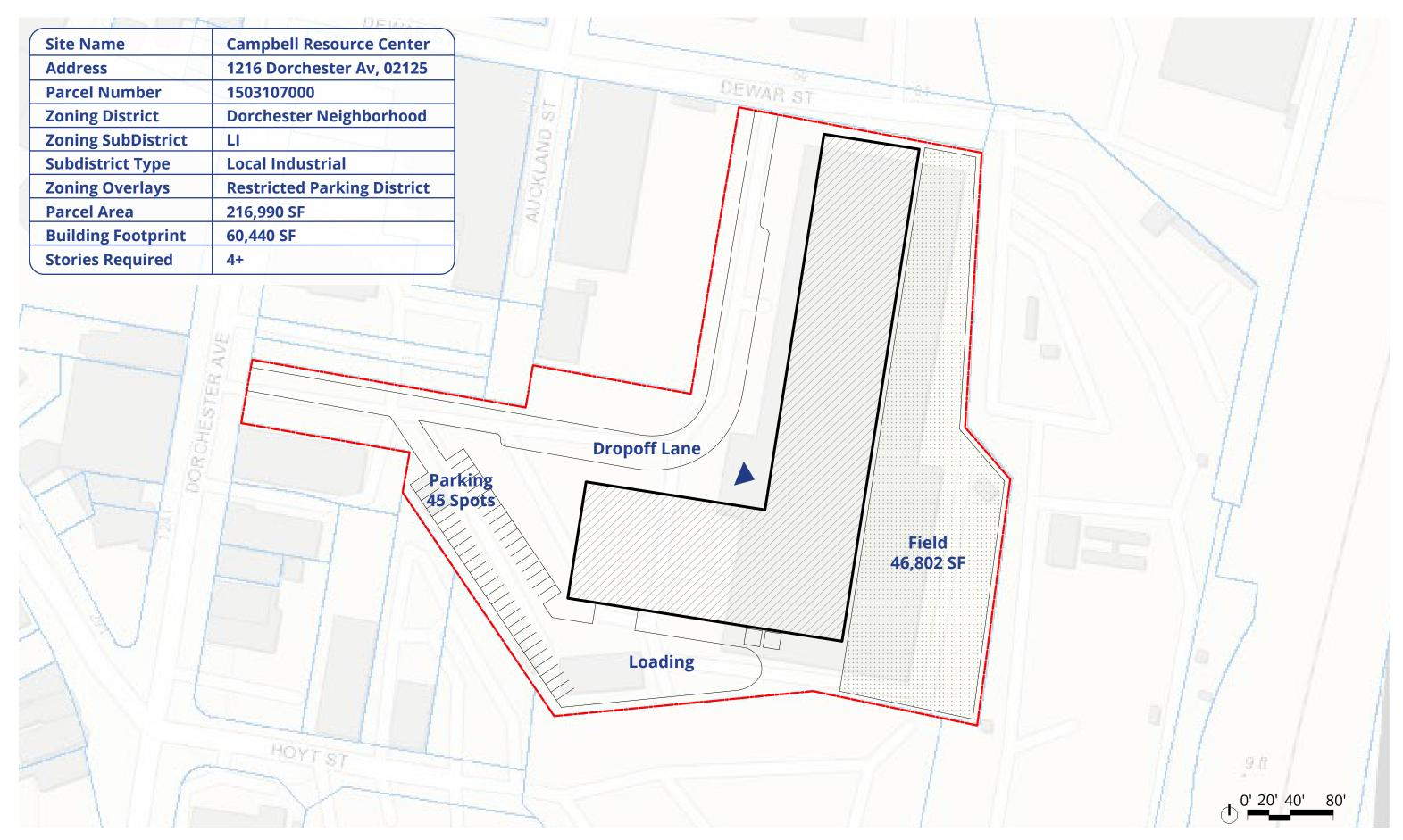




Campbell Resource Center Site Location

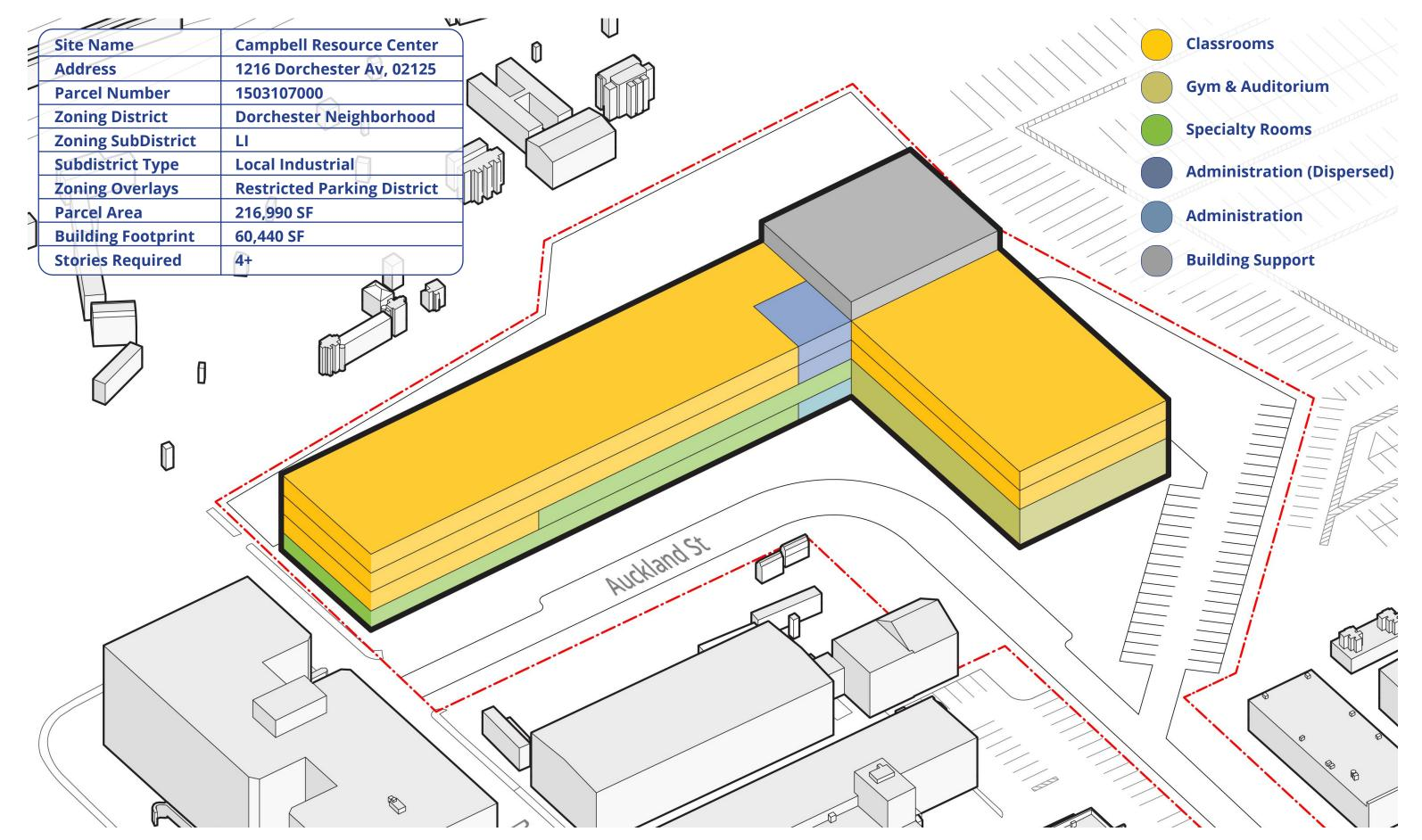
Map view of the Campbell Resource Center

0' 150' 300'



Campbell Site Plan

Roof plan of proposed building



Campbell Massing Axon

Massing with program blocks